
Appendix D

Environmental Clearance Projects


Appendix D contains a list of projects that are not planned for construction within the four-year time frame of the TIP, but are referenced in the current Transportation Improvement Program in order to allow engineering, feasibility, or environmental clearance efforts to continue.

Please note that most of these projects are preliminary and do not represent any commitment of construction funding, but strictly intent to pursue environmental clearance activities consistent with early project development. Consistency with the Mobility Plan will be reexamined as alternatives are explored in these studies and environmental clearance efforts.



This page is intentionally blank

Environmental Clearance Projects Fort Worth District



This page is intentionally blank

DALLAS-FORT WORTH MPO FY 2011-2014 TRANSPORTATION IMPROVEMENT PROGRAM FORT WORTH DISTRICT PROJECTS APPENDIX D

					APPENDIX D	
DISTRICT	COUNTY	CSJ	HWY	PHASE	CITY	PROJECT SPONSOR
FORT WORTH LIMITS FROM: LIMITS TO: TIP DESCRIPTION: REMARKS:		DWAY 2 TO 4 LANES			OTHER ROVEMENTS (PHASE TO TIP 11896/CSJ 000	MTP REFERENCE: TSM2-001, RSA1-805.05
						r rojost riistory.
FORT WORTH LIMITS FROM: LIMITS TO: TIP DESCRIPTION: REMARKS:	AND WEST F	0008-13-210 B OVER W FORK OF TORK OF TRINITY RE RIDGES AS A PART C	LIEF OF IH 820 COR		TARRANT OVEMENTS	TXDOT-FORT WORTH REV DATE: 07/2010 MPO PROJECT ID: 53101 MTP REFERENCE: FT1-151.20.1 Project History:
FORT WORTH LIMITS FROM: LIMITS TO: TIP DESCRIPTION: REMARKS:	SH 121	0008-13-221 50 MI S OF TRINITY B DENING TO PROVIDE		E AL LANES	FORT WORTH	TXDOT-FORT WORTH REV DATE: 07/2010 MPO PROJECT ID: 54062 MTP REFERENCE: FT1-151.20.1
						Project History:
FORT WORTH LIMITS FROM: LIMITS TO: TIP DESCRIPTION: REMARKS:	ADDITIONAL	APACITY OF THE BR	RN LANES		FORT WORTH M 6 TO 8 LANES BY AI DING DESIGN; 325001	MTP REFERENCE: TSM2-001
FORT WORTH LIMITS FROM: LIMITS TO: TIP DESCRIPTION: REMARKS:	FRONTAGE 820 FOR AN		NS; AND ADD	2 MANAGED	FORT WORTH RY LANES AND 2/3 TO LANES FROM BASSW	
FORT WORTH LIMITS FROM: LIMITS TO: TIP DESCRIPTION: REMARKS: PENDING	LANES AND SH 183 ON E SIDE, AND 2 SIDE AND RE REVISE SCO	2 TO 2/3 DISCONTINI ACH SIDE, 2 TO 2/3/4 TO 2/3 DISCONTINU ECONSTRUCT SH 12	JOUS FRONT I FRONTAGE OUS FRONTA	AGE ROAD (ROADS FRO GE ROADS F	FORT WORTH INTERMITTENT AUXIL CONNECTIONS FROM M SH 183 TO SH 121 C PROM SH 121 TO IH 30	IH 820 TO MTP REFERENCE: FT1-5.50.1, FT1-5.50.2, IN1- DN EACH 5.11.1, FT1-5.60.1
FORT WORTH LIMITS FROM: LIMITS TO: TIP DESCRIPTION: REMARKS:	US 377 AND	0080-04-090 R CROSSINGS ON SH 171 IN CRESSON FRR GRADE SEPARA		E,R ERPASS BOT	HOOD H RRS	TXDOT-FORT WORTH REV DATE: 07/2010 MPO PROJECT ID: 54061 MTP REFERENCE: TSM2-001 Project History:

DALLAS-FORT WORTH MPO FY 2011-2014 TRANSPORTATION IMPROVEMENT PROGRAM FORT WORTH DISTRICT PROJECTS APPENDIX D

DALLAS-FORT WORTH MPO
PAGE: 2
PANSPORTATION IMPROVEMENT PROGRAM

APPENDIX D									
DISTRICT	COUNTY	CSJ	HWY F	PHASE	CITY	PROJECT SPONSOR			
FORT WORTH LIMITS FROM: LIMITS TO: TIP DESCRIPTION: REMARKS:	HOOD FM 167 NORTH EAST OF OLD AC WIDEN 4 LANE TO		US 377	E,R	HOOD	TXDOT-FORT WORTH REV DATE: 07/2010 MPO PROJECT ID: 54071 MTP REFERENCE: RSA1-450.3			
						Project History:			
FORT WORTH LIMITS FROM: LIMITS TO: TIP DESCRIPTION: REMARKS:	TARRANT US 81/287 DENTON COUNTY RECONSTRUCT F ROAD LANES CONGRESSIONA	FROM 4 TO 6 LAN		C AGED TOL	FORT WORTH L LANES AND 4 FRONTAGE	TXDOT-FORT WORTH REV DATE: 05/2011 MPO PROJECT ID: 54104.1 MTP REFERENCE: FT1-5.20.2 Project History:			
FORT WORTH LIMITS FROM: LIMITS TO: TIP DESCRIPTION: REMARKS:	TARRANT DENTON COUNTY EAGLE PARKWAY RECONSTRUCT F ROAD LANES	(IH 35W ES WITH 4 HOV	C /MANAGEI	FORT WORTH D LANES AND 4/6 FRONTAG	TXDOT-FORT WORTH REV DATE: 03/2011 MPO PROJECT ID: 54104.2 E MTP REFERENCE: FT1-5.20.2 Project History:			
FORT WORTH LIMITS FROM: LIMITS TO: TIP DESCRIPTION: REMARKS:	TARRANT BOOTH CALLOW, RUFE SNOW DRI' INTERSECTION IN SIDEWALKS AT 3	VE MPROVEMENTS 1	SH 183 O ADD RIGHT T	C TURN LANE	RICHLAND HILLS ES, CURB & GUTTER AND	TXDOT-FORT WORTH REV DATE: 02/2012 MPO PROJECT ID: 20159 MTP REFERENCE: TSM2-001, BP2-017 Project History:			
FORT WORTH LIMITS FROM: LIMITS TO: TIP DESCRIPTION: REMARKS:	TARRANT 0.7 MI S OF DENV 0.6 MI N OF FM 18 CONST 6 LN FWY MANAGEMENT S'	386 ', GR SEP AT NINI	SH 199 E MILE AZLE RD	E & HANGE	FORT WORTH R CUTOFF RD AND TRAFFI	TXDOT-FORT WORTH REV DATE: 07/2010 MPO PROJECT ID: 54076 C MTP REFERENCE: FT1-14.20.5 Project History:			
FORT WORTH LIMITS FROM: LIMITS TO: TIP DESCRIPTION: REMARKS:	TARRANT EAST FRONTAGE REHABILITATE BI TO BE LET WITH	RIDGE		E,R JECT	AZLE	TXDOT-FORT WORTH REV DATE: 07/2010 MPO PROJECT ID: 54078 MTP REFERENCE: MO3-002 Project History:			
FORT WORTH LIMITS FROM: LIMITS TO: TIP DESCRIPTION: REMARKS:	TARRANT ON IH 20 FRONTA LAKESHORE DRI CONSTRUCT IH 2 ONE WAY FRONT ADD TO TIP/STIP;	VE IN HUDSON O TO FRONTAGE RO TAGE ROAD	AKS AD AND RAMPS	, CONVER	HUDSON OAKS IT SOUTH FRONTAGE ROAI	HUDSON OAKS REV DATE: 05/2012 MPO PROJECT ID: 11754.2 D TO MTP REFERENCE: FT1-30.10.4 Project History:			

DALLAS-FORT WORTH MPO FY 2011-2014 TRANSPORTATION IMPROVEMENT PROGRAM

PAGE: 3

FORT WORTH DISTRICT PROJECTS APPENDIX D

DISTRICT	COUNTY	CSJ	HWY	PHASE	APPENDIX D CITY	PROJECT SPONSOR
FORT WORTH LIMITS FROM: LIMITS TO: TIP DESCRIPTION: REMARKS:		0363-01-110 GER ROAD (HURST T FROM 4 LANE TO		E,R DED	HURST	TXDOT-FORT WORTH REV DATE: 07/2010 MPO PROJECT ID: 54065 MTP REFERENCE: RSA1-125.4 Project History:
FORT WORTH LIMITS FROM: LIMITS TO: TIP DESCRIPTION: REMARKS:	TARRANT JOHN MCCAIN HALL-JOHNSO WIDEN FROM SIGNAL SYSTE	N ROAD 4 TO 6 LANES INCL	SH 26 LUDING C&G,	C,E STORM SEW	COLLEYVILLE /ER, BRIDGES, AND U	TXDOT-FORT WORTH REV DATE: 02/2011 MPO PROJECT ID: 11153 JPGRADE MTP REFERENCE: RSA1-125.0, TSM2-001 Project History:
FORT WORTH LIMITS FROM: LIMITS TO: TIP DESCRIPTION: REMARKS:	TARRANT HALL-JOHNSO CHEEK SPARG 4 TO 6 LANES, SIGNAL SYSTE	GER ADD CURB & GUT	SH 26 TER, STORM	R SEWER, REF	COLLEYVILLE PLACE BRIDGES, AND	TXDOT-FORT WORTH REV DATE: 02/2011 MPO PROJECT ID: 11153.2 UPGRADE MTP REFERENCE: RSA1-125.0 Project History:
FORT WORTH LIMITS FROM: LIMITS TO: TIP DESCRIPTION: REMARKS:	WIDEN 2 LANE	0504-04-910 TH) RRANT COUNTY LIN TO ULTIMATE 4 LIN TO APPENDIX D		C,E	OTHER	NTTA REV DATE: 02/2011 MPO PROJECT ID: 52473 MTP REFERENCE: FT1-11.120.1 Project History:
FORT WORTH LIMITS FROM: LIMITS TO: TIP DESCRIPTION: REMARKS:		0718-02-045 AD (MCELROY) LANE DIVIDED	FM 156	C,E,R	FORT WORTH	TXDOT-FORT WORTH REV DATE: 07/2010 MPO PROJECT ID: 11244.1 MTP REFERENCE: NRSA1-FTW-4 Project History:
FORT WORTH LIMITS FROM: LIMITS TO: TIP DESCRIPTION: REMARKS:	JOHNSON BU 287 P US 67 DEVELOP SCH	0747-05-035 HEMATIC TO REALI	FM 157 GN ROADWA\	C,E	JOHNSON	TXDOT-FORT WORTH REV DATE: 07/2010 MPO PROJECT ID: 54053 MTP REFERENCE: RSA1-413.0, RSA1-413.1, RSA1-413.2 Project History:
FORT WORTH LIMITS FROM: LIMITS TO: TIP DESCRIPTION: REMARKS:	STALCUP WES				FORT WORTH	FORT WORTH REV DATE: 02/2012 MPO PROJECT ID: 11252.2 N (PHASE 2) MTP REFERENCE: RSA1-135.1, RSA1-135.2, RSA1-135.3

PAGE: 4

DALLAS-FORT WORTH MPO FY 2011-2014 TRANSPORTATION IMPROVEMENT PROGRAM FORT WORTH DISTRICT PROJECTS

1 0111	WORTH DIOTRIC
	ADDENIDIY

					APPENDIX D	
DISTRICT	COUNTY	CSJ	HWY	PHASE	CITY	PROJECT SPONSOR
FORT WORTH LIMITS FROM: LIMITS TO: TIP DESCRIPTION: REMARKS:	FORT WORTH REPLACE BRI			E,R GE	FORT WORTH	TXDOT-FORT WORTH REV DATE: 07/2010 MPO PROJECT ID: 52333 MTP REFERENCE: MO3-002 Project History:
FORT WORTH LIMITS FROM: LIMITS TO: TIP DESCRIPTION: REMARKS:	INCLUDING C		E ANDERSON/I G; QUALIFYIN	G STREET I	FORT WORTH VESTRIDGE & SUNSET FURNITURE, CROSSWALKS	FORT WORTH REV DATE: 11/2011 MPO PROJECT ID: 11325 ; NEW MTP REFERENCE: BP2-017 NOX (LBS/DAY): 0.02 VOC (LBS/DAY): 0.04 Project History:
FORT WORTH LIMITS FROM: LIMITS TO: TIP DESCRIPTION: REMARKS:	BRIDGE TO O	0902-48-622 ET TO BRIDGE ON E AKLAND BLVD; IN FO APPROACHES CROS F WORTH AGMT EXE	ORT WORTH SSING TRINITY			TXDOT-FORT WORTH REV DATE: 07/2010 MPO PROJECT ID: 11408 MTP REFERENCE: RSA1-119.0 Project History:
FORT WORTH LIMITS FROM: LIMITS TO: TIP DESCRIPTION: REMARKS:	AT BYPASS C REVIEW OF E	NNEL BY WHITE SET	CUMENT AND		FORT WORTH C FOR FUTURE CROSSING	TXDOT-FORT WORTH REV DATE: 07/2010 MPO PROJECT ID: 53125 OF MTP REFERENCE: NRSA1-FTW-25 Project History:
FORT WORTH LIMITS FROM: LIMITS TO: TIP DESCRIPTION: REMARKS:	UNIVERSITY (PEDESTRIAN	OR .	NCLUDES SIDE	EWALKS AN	FORT WORTH REET; FROM TRINITY RIVER ID STREETSCAPING	FORT WORTH R REV DATE: 11/2011 MPO PROJECT ID: 11328.2 MTP REFERENCE: SD2-004 Project History:
FORT WORTH LIMITS FROM: LIMITS TO: TIP DESCRIPTION: REMARKS:	IN FORT WOR		E WITH 4 THRI	C J LANES AN	FORT WORTH	FORT WORTH REV DATE: 11/2011 MPO PROJECT ID: 11763 MTP REFERENCE: NRSA1-FTW-11 Project History:
FORT WORTH LIMITS FROM: LIMITS TO: TIP DESCRIPTION: REMARKS:	THE WEST BY ON THE SOUT PEDESTRIAN	THE FWW RAILROATH BY THE COLUMBI AMENITIES; LANDSO CAMORE SCHOOL F	AD/TRANSIT CO US TRAIL; ON T CAPING; BIKE	ORRIDOR THE NORTH TRAIL; STR	FORT WORTH BY SUMMER CREEK BLVD; OF THE BY SUMMERS MEADOWS BET CONSTRUCTION INCLUSES	DR MPO PROJECT ID: 11380

MONDAY, JUNE 25, 2012 10:04:56 AM			FY 2011-2014 F	DALLAS- I TRANSPOI FORT WORT	PAGE: 5 PROGRAM	
DISTRICT	COUNTY	CSJ	HWY	PHASE	CITY	PROJECT SPONSOR
FORT WORTH LIMITS FROM: LIMITS TO: TIP DESCRIPTION: REMARKS:	CONSTRUCT N	JM; ABRAM STREE EW BIKE TRAIL, 8 F	OOT SIDEWA	LKS, PEDES	ARLINGTON STRIAN LIGHTING, BENCHI ACLES, & BIKE RACKS (1 M	
FORT WORTH LIMITS FROM: LIMITS TO: TIP DESCRIPTION: REMARKS:	ON NEW HOPE TRACKS PEDESTRIAN A		DALE PARKWA	Y TO THE U	KENNEDALE EW HOPE RD INION PACIFIC RAILROAD CTING KENNEDALE:	KENNEDALE REV DATE: 05/2011 MPO PROJECT ID: 11384 MTP REFERENCE: SD2-004 NOX (LBS/DAY): 0.07 VOC (LBS/DAY): 0.17 Project History:
FORT WORTH LIMITS FROM: LIMITS TO: TIP DESCRIPTION: REMARKS:	TARRANT ANDERSON; ON US 377; IN HAL' CONSTRUCT 4		CS UTH OF IH 820	C,E	HALTOM CITY	TXDOT-FORT WORTH REV DATE: 02/2012 MPO PROJECT ID: 11764 MTP REFERENCE: NRSA1-FTW-13 Project History:
FORT WORTH LIMITS FROM:	TARRANT ON RIVERSIDE	0902-48-956 DRIVE; STONE CR	CS EEK	C,E,R	FORT WORTH	FORT WORTH REV DATE: 07/2010 MDD DD0/50T ID: 00450

FORT WORTH	TARRANT	0902-48-956	CS	C,E,R	FORT WORTH	FORT WORTH
LIMITS FROM:	ON RIVERSIDE	DRIVE; STONE CF	REEK			REV DATE: 07/2010
LIMITS TO:	REDWOOD CR	EEK				MPO PROJECT ID: 20153
TIP	CONSTRUCT N	IEW 4 LANE BRIDG	E OVER F	OSSIL CREEK W	/ITH SIDEWALKS	
DESCRIPTION:						MTP REFERENCE: NRSA1-FTW-27
REMARKS:						
						Project History:

FORT WORTH	TARRANT	0902-48-960	VA	С	NORTH RICHLAND HILL	NORTH RICHLAND	HILLS	
LIMITS FROM:	SNIDER STREET NORTHEAST PA		OJECT; ON	N MAIN STREET,	SNIDER STREET, AND	REV DATE:	07/2010	
LIMITS TO:		AND ON THE EAC		, -	PARKWAY ON THE NORTH;	MPO PROJE	CT ID:	1

11383 DAVIS BOULEVARD ON THE EAST; AND CENTER STREET ON THE WEST

PEDESTRIAN AMENITIES; LANDSCAPING; SIGNALIZATION; STREET CONSTRUCTION DESCRIPTION: INCLUDES EXTENDING MAIN STREET TO CONNECT TO DAVIS BLVD (2 LANES) MTP REFERENCE: SD3-003 REMARKS:

Project History:

FORT WORTH TARRANT 0902-48-971 E,T FORT WORTH **FWTA** LIMITS FROM: TRINITY RAILWAY EXPRESS REV DATE: 07/2010 LIMITS TO:

MPO PROJECT ID: 11264.3 PHASE III OF THE DOWNTOWN Y-CONNECTION; ENGINEERING STUDY ALONG RAIL TIP

DESCRIPTION: CORRIDOR MTP REFERENCE: TR1-10338

REMARKS:

FORT WORTH TARRANT 0902-48-974 **VARIOUS NCTCOG** REGIONAL GOODS MOVEMENT PROGRAM

LIMITS TO: MPO PROJECT ID: 11613 CONDUCT PLANNING ACTIVITIES IN SUPPORT OF THE REGION'S GOODS MOVEMENT

TIP DESCRIPTION: MTP REFERENCE: F3-007 REMARKS:

Project History: SPLIT FROM TIP CODE 11621

Project History:

REV DATE: 02/2012

LIMITS FROM:

PAGE: 6

DALLAS-FORT WORTH MPO FY 2011-2014 TRANSPORTATION IMPROVEMENT PROGRAM FORT WORTH DISTRICT PROJECTS

APPENDIX D


DISTRICT	COUNTY	CSJ	HWY	PHASE	CITY	PROJECT SPONSOR
FORT WORTH LIMITS FROM: LIMITS TO: TIP DESCRIPTION: REMARKS:	TARRANT SOUTHWEST TO CONSTRUCTION				VARIOUS ECT	FWTA REV DATE: 11/2011 MPO PROJECT ID: 11543.3 MTP REFERENCE: TR1-10315.1 NOX (LBS/DAY): 332.91 VOC (LBS/DAY): 266.75 Project History: ENG PHASE IN FY 2014
FORT WORTH LIMITS FROM: LIMITS TO: TIP DESCRIPTION: REMARKS:	TARRANT DFW INTERNATION COTTONBELT RATE CONSTRUCT NE CONNECTION TO TMF DOLLARS	AILWAY W RAIL CONNEC	VA TION; DFW INT	E ERNATION	FORT WORTH IAL AIRPORT INTERMODAL	FWTA REV DATE: 07/2010 MPO PROJECT ID: 11515 MTP REFERENCE: TR1 10315.0, TR3-007 Project History:
FORT WORTH LIMITS FROM: LIMITS TO: TIP DESCRIPTION: REMARKS:	CLEBURNE RAIL	CORRIDOR ON TENITIES; LANDS	THE WEST		JOSHUA JUND BY HWY 174 ON THE E RUCTION INCLUDES EXTEN	MPO PROJECT ID: 11386
FORT WORTH LIMITS FROM: LIMITS TO: TIP DESCRIPTION: REMARKS:	HOOD DOWNTOWN GR EXISTING TRAIL CONTRUCT HIKE LOCAL LET		VA DMENTS IN TIME	E,R E" TRAIL PI	GRANBURY HASE II	TXDOT-FORT WORTH REV DATE: 07/2010 MPO PROJECT ID: 54073 MTP REFERENCE: BP2-002 Project History:
FORT WORTH LIMITS FROM: LIMITS TO: TIP DESCRIPTION: REMARKS:	TARRANT 1.0 MI W OF SH 3 GREAT SOUTHW CONST DIR CON	EST PKWY	IH 30 360 & TRAFFIC	E,R C MANAGE	ARLINGTON MENT SYSTEM	TXDOT-FORT WORTH REV DATE: 07/2010 MPO PROJECT ID: 11253.2 MTP REFERENCE: IN1-9.28.1 Project History:
FORT WORTH LIMITS FROM: LIMITS TO: TIP DESCRIPTION: REMARKS:	TARRANT MORRISON DRIV REHAB & WIDEN TO REPLACE IN	THE 2 LANE BR		E,R	FORT WORTH	TXDOT-FORT WORTH REV DATE: 07/2010 MPO PROJECT ID: 54067 MTP REFERENCE: MO3-002 Project History:
FORT WORTH LIMITS FROM: LIMITS TO: TIP DESCRIPTION: REMARKS:	PARKER SH 171 IH 20; IN WEATH WIDEN FROM 2 L		FM 1884 WITH RAISED N	E MEDIAN	WEATHERFORD	TXDOT-FORT WORTH REV DATE: 07/2010 MPO PROJECT ID: 54004 MTP REFERENCE: NRSA1-FTW-43 Project History:

DALLAS-FORT WORTH MPO FY 2011-2014 TRANSPORTATION IMPROVEMENT PROGRAM FORT WORTH DISTRICT PROJECTS APPENDIX D

PAGE: 7

CITY **PROJECT SPONSOR** DISTRICT COUNTY CSJ HWY PHASE FORT WORTH **TARRANT** 1978-01-050 FM 1938 C,E,R SOUTHLAKE **TXDOT-FORT WORTH** LIMITS FROM: REV DATE: 07/2010 FM 1709 LIMITS TO: RANDOL MILL RD/WESTLAKE C/L MPO PROJECT ID: 11735 & 11752 RECONSTRUCT AND WIDEN 2 LANE COUNTY ROAD TO A 4 LANE DIVIDED WITH AUXILIARY TIP DESCRIPTION: LANES; INCLUDING INTERSECT W/FM 1709 MTP REFERENCE: RSA1-120.51, RSA1-120.6, TSM2-**REMARKS:** AS FUNDING BECOMES AVAILABLE; WILL ATTEMPT TO ADVANCE PROJECT NOX (LBS/DAY): 0.38 VOC (LBS/DAY): 1.65 **Project History:** FORT WORTH **TARRANT** 2208-01-061 **SP 303** E,R FORT WORTH TXDOT-FORT WORTH LIMITS FROM: STALCUP; ON ROSEDALE REV DATE: 07/2010 LIMITS TO: IH 820 MPO PROJECT ID: 51328 RECONSTRUCT FACILITY FROM 4 UNDIVIDED TO 4/6 LANE DIVIDED ROADWAY **DESCRIPTION:** MTP REFERENCE: RSA1-135.3 REMARKS: PARTNERSHIP PROGRAM #11252 W/0902-48-453_ **Project History:** FORT WORTH **TARRANT** 2266-02-054 ARLINGTON TXDOT-FORT WORTH SH 360 E.R LIMITS FROM: AVE K/BROWN BLVD REV DATE: 03/2011 LIMITS TO: ABRAM STREET MPO PROJECT ID: 51345 RECONSTRUCT FROM 6 LANES TO 6 LANES FROM AVE K/BROWN BLVD TO IH 30 AND TIP RECONSTRUCT FROM 6 TO 8 LANES FROM IH 30 TO ABRAM ST WITH SH 180 INTERCHANGE MTP REFERENCE: DESCRIPTION: REMARKS: TIP AMENDMENT **Project History:** FORT WORTH TARRANT 2266-02-086 SH 360 E.R ARLINGTON TXDOT-FORT WORTH LIMITS FROM: ABRAM STREET REV DATE: 03/2011 LIMITS TO: IH 20 MPO PROJECT ID: 51346 TIP RECONSTRUCT FROM 6 TO 8 LANES DESCRIPTION: MTP REFERENCE: FT1-9.30.1 **REMARKS:** TIP AMENDMENT **Project History:** FORT WORTH **TARRANT** 2266-02-136 SH 360 C **MANSFIELD** NTTA LIMITS FROM: GREEN OAKS BLVD IN MANSFILED REV DATE: 03/2011 MPO PROJECT ID: LIMITS TO: US 287 54089 CONSTRUCT 6/8 LANE TOLLWAY FROM SUBLETT RD/CAMP WISDOM RD TO DEBBIE LANE **DESCRIPTION:** AND CONSTRUCT 6 LANE TOLLWAY FROM DEBBIE LANE TO US 287 MTP REFERENCE: FT1-9.40.1 REMARKS: **Project History:** FORT WORTH **TARRANT** 3559-02-007 SH 170 C VARIOUS NTTA LIMITS FROM: IH 35W REV DATE: 03/2011 LIMITS TO: DENTON C/L MPO PROJECT ID: 54088 CONSTRUCT 6 LANE TOLLWAY BETWEEN EXISTING FRONTAGE ROADS **DESCRIPTION:** MTP REFERENCE: FT1-10 20 1 REMARKS: **Project History:**

Environmental Clearance Projects Dallas District



This page is intentionally blank

PAGE: 1

DALLAS-FORT WORTH MPO FY 2011-2014 TRANSPORTATION IMPROVEMENT PROGRAM

DALLAS DISTRICT PROJECTS
APPENDIX D

DISTRICT	COUNTY	CSJ	HWY	PHASE	CITY	PROJECT SPONSOR
DALLAS LIMITS FROM: LIMITS TO: TIP DESCRIPTION: REMARKS:	ROCKWALL AT FM 549 RECONSTRUC' RAMPS CONST		IH 30 NT FM 549 INC	E,R LUDING 2/3	ROCKWALL LANE FRONTAGE RDS AND	TXDOT-DALLAS REV DATE: 07/2010 MPO PROJECT ID: 52229 MTP REFERENCE: FT1-23.40.1, FT1-23.40.2 Project History:
DALLAS LIMITS FROM: LIMITS TO: TIP DESCRIPTION: REMARKS:	PKWY UNDERF	0047-06-133 OM PGBT TO NB U PASSES; AUX LN N PRTR FUNDS IN 20	B TO PARK E	XIT RMP	PLANO ; WIDEN DART RR & PLANO ; PE IN 2011	TXDOT-DALLAS REV DATE: 07/2010 MPO PROJECT ID: 11716 MTP REFERENCE: TSM2-003 Project History:
DALLAS LIMITS FROM: LIMITS TO: TIP DESCRIPTION: REMARKS:	COLLIN LEGACY DRIVE SH 121 SOUTH WIDEN 6 LANE LANES DFW RTR 121-0	(SPUR 399) FREEWAY TO 8 LA	US 75 ANES AND FR	C ONTAGE RC	VARIOUS DADS FROM FOUR LANES TO	TXDOT-DALLAS REV DATE: 07/2010 MPO PROJECT ID: 20019 O SIX MTP REFERENCE: FT1-23.40.1, FT1-23.40.2 Project History:
DALLAS LIMITS FROM: LIMITS TO: TIP DESCRIPTION: REMARKS:	NORTH OF MID			C,E,R VEMENTS; /	RICHARDSON ADD RIGHT HAND TURN LAN	TXDOT-DALLAS REV DATE: 11/2011 MPO PROJECT ID: 11465 IES MTP REFERENCE: TSM2-001 Project History: MOVED FROM FY 2013 TO APPENDIX D DUE TO FC
DALLAS LIMITS FROM: LIMITS TO: TIP DESCRIPTION: REMARKS:	SYSTEM EVALU	0047-07-212 RD IN RICHARDSC JATION STUDY FO T TO FY2015; NON	R CONGESTI		RICHARDSON EMENTS IT/FPAA; PE ONLY	RICHARDSON REV DATE: 02/2012 MPO PROJECT ID: 11795 MTP REFERENCE: TSM2-003 Project History:
DALLAS LIMITS FROM: LIMITS TO: TIP DESCRIPTION: REMARKS:		TY OUTER LOOP (C T AND WIDEN 4 LA	,	C ES AND 2 LA	MELISSA/ANNA NE FRONTAGE ROADS EAC	TXDOT-DALLAS REV DATE: 02/2012 MPO PROJECT ID: 20198 H MTP REFERENCE: FT1-23.20.1 Project History:
DALLAS LIMITS FROM: LIMITS TO: TIP DESCRIPTION: REMARKS:	US 77 NORTH (0048-04-079 DF WAXAHACHIE DF WAXAHACHIE T AND WIDEN FRO O 2 PROJECTS	IH 35E	E,R D 6 LANES	OTHER	TXDOT-DALLAS REV DATE: 07/2010 MPO PROJECT ID: 51422 MTP REFERENCE: FT1-7.100.5 Project History:

DALLAS-FORT WORTH MPO FY 2011-2014 TRANSPORTATION IMPROVEMENT PROGRAM DALLAS DISTRICT PROJECTS

PAGE: 2

APPENDIX D CITY PROJECT SPONSOR DISTRICT COUNTY CSJ HWY PHASE **DALLAS** DENTON 0081-03-049 US 377 **OTHER** Е TXDOT-DALLAS LIMITS FROM: SH 114 REV DATE: 07/2010 LIMITS TO: SOUTH OF FM 1171 MPO PROJECT ID: 20123 WIDEN 2 LANE TO 4 LANE DIVIDED URBAN TIP DESCRIPTION: MTP REFERENCE: RSA1-368.03 REMARKS: **Project History: DALLAS** COLLIN 0091-03-022 Е OTHER **TXDOT-DALLAS** SH 289 LIMITS FROM: N BUS 289C, NORTH OF CELINA REV DATE: 07/2010 LIMITS TO: N CR 60/CR 107 (GRAYSON C/L) MPO PROJECT ID: 54023 RECONSTRUCT AND WIDEN 2 LN RURAL HIGHWAY TO 6 LNS TIP DESCRIPTION: MTP REFERENCE: RSA1-202.1 REMARKS: **Project History: DALLAS** COLLIN 0091-05-053 C,E,R OTHER **PLANO** LIMITS FROM: AT INTERSECTION OF PLANO PARKWAY REV DATE: LIMITS TO: MPO PROJECT ID: 11461 INTERSECTION IMPROVEMENTS INCL RIGHT AND LEFT TURN LANES; U-TURNS, AND **DESCRIPTION:** SIGNAL MODS ON ALL APPROACHES MTP REFERENCE: TSM2-001 REMARKS: LOCAL LET CITY OF PLANO; LET DELAYED BY CITY; MICHIGAN LEFTS **Project History: DALLAS** DALLAS 0092-01-052 US 175 C,R OTHER **TXDOT-DALLAS** LIMITS FROM: ON SM WRIGHT BLVD; BUDD ST **REV DATE:** 11/2011 LIMITS TO: IH 45/JULIUS SCHEPPS MPO PROJECT ID: 20062 PE & ENVIRONMENTAL FUNDING FOR THE RECONSTRUCTION TO AN ARTERIAL TIP **DESCRIPTION:** BOULEVARD, INCLUDING DEMOLITION OF BRIDGES, RETAINING WALLS AND FREEWAY MTP REFERENCE: FT1-29.10.1, RSA1-84.3, RSA1-MAINLANES 84.4 REMARKS: RTR 121-DA2 AND RTR 121-DA1 FUNDS **Project History:** DALLAS DALLAS 0092-14-080 IH 345 F DALLAS TXDOT-DALLAS LIMITS FROM: EAST OF DOWNTOWN BETWEEN IH 30 REV DATE: 02/2012 LIMITS TO: AND SPUR 366 (WOODALL RODGERS FREEWAY) MPO PROJECT ID: 20266 BRIDGE RECONSTRUCTION **DESCRIPTION:** MTP REFERENCE: M03-002 REMARKS: CHANGE FUNDING SOURCE FROM Project History: PROP 12 TO CAT 11 TXDOT-DALLAS DALLAS С **IRVING** DALLAS 0094-03-065 SH 183 LIMITS FROM: WEST OF SH 161 **REV DATE:** 06/2012 LIMITS TO: 0.66 MILE WEST OF LOOP 12 MPO PROJECT ID: 20210 RECONSTRUCT 6 TO 6 MAINLANES, ADD 2 CONCURRENT HOV/MANAGED LANES, AND 4/6 **DESCRIPTION:** LANE FRONTAGE ROADS (PHASED IMPLEMENTATION/CONSTRUCTION OF SH 183 MTP REFERENCE: FT1-22.30.1, F3-004 CORRIDOR) REMARKS: ADD PHASE PENDING FHWA APPROVAL **Project History:** OTHER DALLAS DALLAS 0094-03-104 SH 183 F TXDOT-DALLAS EAST OF BELT LINE ROAD LIMITS FROM: REV DATE: 07/2010 LIMITS TO: CARL RD MPO PROJECT ID: 53044 CONSTRUCT 3 LANE WESTBOUND FRONTAGE ROAD AND SOUNDWALLS **DESCRIPTION:** MTP REFERENCE: FT1-22.30.1 REMARKS: **Project History:**

DALLAS-FORT WORTH MPO FY 2011-2014 TRANSPORTATION IMPROVEMENT PROGRAM DALLAS DISTRICT PROJECTS

PAGE: 3

APPENDIX D CITY PROJECT SPONSOR DISTRICT COUNTY CSJ HWY PHASE **DALLAS** DALLAS 0094-03-114 SH 183 **IRVING TXDOT-DALLAS** E.R LIMITS FROM: WILLIAM BREWSTER ST. REV DATE: 07/2010 LIMITS TO: EAST OF CARL RD. MPO PROJECT ID: 54021 CONSTRUCT 2/3 LANE EASTBOUND FRONTAGE ROAD TIP DESCRIPTION: MTP REFERENCE: FT1-22.30.1 REMARKS: **Project History: DALLAS** DALLAS 0094-07-015 С **IRVING TXDOT-DALLAS** SH 183 LIMITS FROM: 1.0 MILE EAST OF LOOP 12 REV DATE: 06/2012 LIMITS TO: WEST END OF ELM FORK TRINITY RIVER BRIDGE MPO PROJECT ID: 53193 RECONSTRUCT 6 TO 6 MAINLANES, ADD 2 CONCURRENT HOV/MANAGED LANES, AND 4/6 DESCRIPTION: LANE FRONTAGE ROADS (PHASED IMPLEMENTATION/CONSTRUCTION OF SH 183 MTP REFERENCE: FT1-22.40.2 CORRIDOR) REMARKS: ADD PHASE PENDING FHWA APPROVAL **Project History: DALLAS** DALLAS SH 183 С **DALLAS TXDOT-DALLAS** 0094-07-020 LIMITS FROM: WEST END OF ELM FORK TRINITY RIVER BRIDGE REV DATE: 06/2012 LIMITS TO: MPO PROJECT ID: 54066 RECONSTRUCT 6/8 TO 6/8 MAINLANES; ADD 2 CONCURRENT HOV/MANAGED LANES, AND TIP DESCRIPTION: 4/6 LANE CONTINUOUS FRONTAGE ROADS (PHASED IMPLEMENTATION/CONSTRUCTION MTP REFERENCE: FT1-22.40.2, FT1-22.40.3, F3-004 OF SH 183 CORRIDOR) REVISE SCOPE RFMARKS: PENDING FHWA APPROVAL **Project History: DALLAS** DALLAS IH 20 E.R **MESQUITE** TXDOT-DALLAS 0095-13-024 LIMITS FROM: IH 20 AT FALCON'S LAIR INTERCHANGE REV DATE: 07/2010 LIMITS TO: MPO PROJECT ID: 52370 CONSTRUCT DIAMOND INTERCHANGE TIP DESCRIPTION: MTP REFERENCE: FT1-23.40.1, FT1-23.40.2 REMARKS: 100% MESQUITE - 3 PAYMNTS OF \$3 MIL (SEE P3) **Project History:** DALLAS COLLIN 0135-02-050 US 380 C **VARIOUS** TXDOT-DALLAS CR 72 (COIT ROAD) LIMITS FROM: **REV DATE:** 02/2012 LIMITS TO: FM 2478 (CUSTER ROAD) MPO PROJECT ID: 20264 WIDEN HIGHWAY FROM FOUR LANES TO SIX LANE DIVIDED TIP **DESCRIPTION:** MTP REFERENCE: RSA1-384.60 REMARKS: Project History: CONSTRUCTION IS FOR FY2015 **DALLAS ELLIS** 0172-08-053 US 287 **OTHER TXDOT-DALLAS** Ε SOUTH OF SH 34 LIMITS FROM: REV DATE: 07/2010 LIMITS TO: MPO PROJECT ID: IH 45 SOUTH OF ENNIS 53082 WIDEN 2-LANE UNDIVIDED HIGHWAY TO 4-LANE DIVIDED HIGHWAY WITH GRADE TIP **DESCRIPTION:** SEPARATED INTERCHANGES AND CONTROL OF ACCESS FT1-1.110.6, IN1-1.560.1, IN1-MTP REFERENCE: 1.561.1, IN1-1.562.1 **REMARKS:** ENNIS BYPASS; PH 2 **Project History:** DALLAS FILIS 0172-08-059 US 287 C **FNNIS TXDOT-DALLAS** LIMITS FROM: AT ENSIGN ROAD IN ENNIS REV DATE: 02/2012 LIMITS TO: MPO PROJECT ID: 11905 TIP CONSTRUCT INTERCHANGE **DESCRIPTION:** MTP REFERENCE: IN1-1.560.1 REMARKS: Project History: CONSTRUCTION FUNDED WITH STP-MM IN 2015

DALLAS-FORT WORTH MPO FY 2011-2014 TRANSPORTATION IMPROVEMENT PROGRAM DALLAS DISTRICT PROJECTS

PAGE: 4

AS DISTRICT PROJ

CITY **PROJECT SPONSOR** DISTRICT COUNTY CSJ HWY PHASE **DALLAS** KAUFMAN 0173-03-015 **SH 34** С **KAUFMAN TXDOT-DALLAS** LIMITS FROM: **US 175** REV DATE: 11/2010 LIMITS TO: SH 243 (MULBERRY ST) IN KAUFMAN MPO PROJECT ID: 54016 CONSTRUCT 4 LANES OF ULTIMATE 6 LANES DIVIDED URBAN ROADWAY & OVERPASS -TIP DESCRIPTION: (NEW LOCATION); PHASE I MTP REFERENCE: RSA1-610.0 REMARKS: ADD CONSTRUCTION PHASE TO APPENDIX D OF TIP/STIP **Project History: DALLAS KAUFMAN** 0173-04-026 **SH 34** Ε OTHER **TXDOT-DALLAS** SH 243 (MULBERRY ST) IN KAUFMAN LIMITS FROM: REV DATE: 07/2010 LIMITS TO: FM 2578/SH 34 INTERS. IN TERRELL MPO PROJECT ID: 54058 CONSTRUCT 4 LN RURAL THOROUGHFARE & STRUCTURE (NEW LOCATION) **DESCRIPTION:** MTP REFERENCE: RSA1-610.1, RSA1-611.1, RSA1-608.3 REMARKS: **Project History: DALLAS** DENTON 0195-02-054 IH 35 F **OTHER TXDOT-DALLAS** LIMITS FROM: US 77 (NORTH OF DENTON) REV DATE: 07/2010 LIMITS TO: FM 3002 (COOKE C/L) MPO PROJECT ID: 54082 WIDENING OF A FREEWAY FACILITY: 4 TO 8 LANES DESCRIPTION: MTP REFERENCE: FT1-3 20 1 REMARKS: **Project History:** DALLAS DENTON 0195-03-050 IH 35F C.E.R DENTON TXDOT-DALLAS LIMITS FROM: US 77 S OF DENTON **REV DATE:** 06/2012 LIMITS TO: **IH 35W** MPO PROJECT ID: 11798.6 TIP RECONSTRUCT 4 LANE TO 6 MAINLANES AND 2/3 LANE FRONTAGE ROAD EACH SIDE **DESCRIPTION:** (PHASED IMPLEMENTATION OF IH 35E CORRIDOR) MTP REFERENCE: FT1-7.10.1, FT1-7.10.2, F3-004 REMARKS: REMOVE FUNDING AND ADD TO APPENDIX D; STAGED IMPLEMENTATION OF ULTIMATE BUILD; FONSI JUL 2005 PENDING FHWA APPROVAL **Project History: DALLAS DALLAS** 0196-03-223 IH 35E E.R **DALLAS TXDOT-DALLAS** LIMITS FROM: LOMBARDY LANE REV DATE: 07/2010 MPO PROJECT ID: LIMITS TO: SPUR 482 (STOREY RD) 52201 CONSTRUCT SB FRONTAGE ROAD AND ENTRANCE AND EXIT RAMPS TIP DESCRIPTION: MTP REFERENCE: FT1-7.50.1 REMARKS: **Project History: DALLAS** 0197-02-107 US 175 **DALLAS TXDOT-DALLAS DALLAS** LIMITS FROM: SH 310 AND SM WRIGHT REV DATE: 11/2011 LIMITS TO: IH 20 MPO PROJECT ID: 11900 RECONSTRUCT AND WIDEN FREEWAY FROM 6 TO 8 LANES WITH AUXILIARY LANES AND TIP DESCRIPTION: DISCONTINUOUS FRONTAGE ROADS MTP REFERENCE: FT1-36.10.1 REMARKS: ADD PROJECT TO APPENDIX D **Project History: DALLAS** DALLAS **CEDAR HILL** TXDOT-DALLAS 0261-02-074 US 67 E.R LIMITS FROM: FM 1382 **REV DATE:** 07/2010 LIMITS TO: 0.606 MILES SOUTH OF IH 20 MPO PROJECT ID: 54086 TIP WIDEN 4 TO 6 LANE; RECONSTRUCT WITH 1 LANE REVERSIBLE HOV/MANAGED **DESCRIPTION:** MTP REFERENCE: FT1-38.20.2 **REMARKS:** FEASIBILITY STUDY COMPLETE JAN 1994; VE STUDY = JUNE 2003 **Project History:**

DALLAS-FORT WORTH MPO FY 2011-2014 TRANSPORTATION IMPROVEMENT PROGRAM DALLAS DISTRICT PROJECTS APPENDIX D

DALLAS-FORT WORTH MPO PAGE: 5
RANSPORTATION IMPROVEMENT PROGRAM

PROJECT SPONSOR DISTRICT COUNTY CSJ CITY HWY PHASE **DALLAS DALLAS DALLAS** 0261-03-030 **US 67** E,R **TXDOT-DALLAS** LIMITS FROM: 0.606 MILES SOUTH OF IH 20 **REV DATE:** 07/2010 LIMITS TO: IH 35E MPO PROJECT ID: 54085 WIDEN 4 TO 6 LANE; RECONSTRUCT WITH 2 LANE REVERSIBLE HOV/MANAGED TIP DESCRIPTION: MTP REFERENCE: FT1-38.10.1 REMARKS: SOUTHERN GATEWAY **Project History:** TXDOT-DALLAS **DALLAS DALLAS** 0353-02-053 SH С **ROANOKE** 114/US 377 LIMITS FROM: AT UP RAILROAD UNDERPASS IN ROANOKE DOT NO 795 342V REV DATE: 02/2012 LIMITS TO: MPO PROJECT ID: 51060 REPLACE RAILROAD UNDERPASS DESCRIPTION: MTP REFERENCE: MO3-002 REMARKS: RTR 161-DE2 Project History: CONSTRUCTION FUNDED IN 2015 WITH CAT 6 & RTR 161-DE2 FUNDING **DALLAS** DENTON 0353-02-072 SH 114 Е FORT WORTH **TXDOT-DALLAS** LIMITS FROM: EAST OF FM 156 REV DATE: 07/2010 MPO PROJECT ID: LIMITS TO: WEST OF IH 35W 53195 CONSTRUCT 6 MAINLANES (EXISTING 6 LANE FRONTAGE ROADS) **DESCRIPTION:** MTP REFERENCE: FT1-12.20.3 **REMARKS: Project History: DALLAS DALLAS IRVING** TXDOT-DALLAS 0353-04-068 SP 348 Ε LIMITS FROM: SH 114 REV DATE: 07/2010 W OF LUNA RD (NEAR ELM FORK TRIN R) MPO PROJECT ID: LIMITS TO: 54054 WIDEN 4 LANE DIVIDED URBAN TO 6 LANE DIVIDED URBAN DESCRIPTION: MTP REFERENCE: RSA1-26.0, RSA1-26.1 REMARKS: **Project History: DALLAS** DALLAS 0353-04-069 SP 348 E.R **DALLAS** TXDOT-DALLAS LIMITS FROM: ON LUNA RD AT NORTHWEST HWY IN DALL REV DATE: 07/2010 LIMITS TO: MPO PROJECT ID: 51240 CONSTRUCT GRADE SEPARATION TIP DESCRIPTION: MTP REFERENCE: RSA1-74.1, RSA1-74.4 NWAO HAS REACHED CONCUR W/ CITY OF DALLAS ON SCHMTC LAYOUT REMARKS: **Project History:** DALLAS DALLAS 0353-04-089 SP 348 DALLAS TXDOT-DALLAS LIMITS FROM: AT NEWKIRK STREET **REV DATE:** 02/2011 LIMITS TO: MPO PROJECT ID: 11740 CONSTRUCT WESTBOUND RIGHT TURN LANE, NORTHBOUND LEFT TURN LANE, INCREASE TIP **DESCRIPTION:** STORAGE FOR THE EASTBOUND/WESTBOUND LEFT TURN LANES AND RADII MTP REFERENCE: TSM2-001 **IMPROVEMENTS** REMARKS: CANCEL PROJECT VOC (LBS/DAY): 1.51 NOX (LBS/DAY): 0.35 **Project History: DALLAS** DALLAS 0353-05-089 SP 244 E.R **DALLAS** DART LIMITS FROM: ON NORTHWEST HIGHWAY (SPUR 244) REV DATE: 07/2010 AT PLANO RD LIMITS TO: MPO PROJECT ID: 537 TIP ADD TURN LANES AND TRAFFIC SIGNAL IMPROVEMENT DESCRIPTION: MTP REFERENCE: TSM2-001 REMARKS: NOX (LBS/DAY): 0.26 VOC (LBS/DAY): 1.11 **Project History:**

PAGE: 6

DALLAS-FORT WORTH MPO FY 2011-2014 TRANSPORTATION IMPROVEMENT PROGRAM DALLAS DISTRICT PROJECTS APPENDIX D

					APPENDIX D	
DISTRICT	COUNTY	CSJ	HWY	PHASE	CITY	PROJECT SPONSOR
DALLAS LIMITS FROM: LIMITS TO: TIP DESCRIPTION: REMARKS:	AT JUPITER	0353-05-090 T HIGHWAY (SPU N LANES ON ALL	·	E,R	DALLAS	DART REV DATE: 07/2010 MPO PROJECT ID: 535 MTP REFERENCE: TSM2-001 NOX (LBS/DAY): 0.25 VOC (LBS/DAY): 1.05 Project History:
DALLAS LIMITS FROM: LIMITS TO: TIP DESCRIPTION: REMARKS:	0.203 MILES WE	0353-06-050 BT OF ROCHELLE ST OF TOM BRAN OF INTERCHANGI		С	DALLAS	TXDOT-DALLAS REV DATE: 02/2011 MPO PROJECT ID: 11527.3 MTP REFERENCE: ITS2-005 NOX (LBS/DAY): 3101.28 VOC (LBS/DAY): 2906.96 Project History:
DALLAS LIMITS FROM: LIMITS TO: TIP DESCRIPTION: REMARKS:	FROM DALLAS O		I		OTHER ND 4 LANE FR RDS; ECT	TXDOT-DALLAS REV DATE: 07/2010 MPO PROJECT ID: 52310 TRANSITIONS MTP REFERENCE: FT1-11.50.2 Project History:
DALLAS LIMITS FROM: LIMITS TO: TIP DESCRIPTION: REMARKS:		AR DENTON CRE IE DIVIDED TO 10		C AY WITH 2 ⁻	LEWISVILLE	TXDOT-DALLAS REV DATE: 08/2011 MPO PROJECT ID: 11239 TAGE ROADS MTP REFERENCE: FT1-11.50.1 Project History: PE FUNDS IN FY 2011
DALLAS LIMITS FROM: LIMITS TO: TIP DESCRIPTION: REMARKS:	DALLAS US 80 EB FRON' NORTH OF LONG ADDITION OF TU LANES	G CREEK RD	SH 352 A CONTINUO	E,R US LEFT TU	OTHER RN LANE AND ADD	TXDOT-DALLAS REV DATE: 07/2010 MPO PROJECT ID: 53098 PRIGHT TURN MTP REFERENCE: RSA1-53.3 Project History:
DALLAS LIMITS FROM: LIMITS TO: TIP DESCRIPTION: REMARKS:	KAUFMAN FM 148 IH 20 IN TERREL CONSTRUCT 0 1	0495-01-058 .L TO 2 LANE EASTB	SP 557 OUND FRONT	C AGE ROAD	TERRELL	TERRELL REV DATE: 08/2011 MPO PROJECT ID: 83224 MTP REFERENCE: FT1-34.10.1 Project History:
DALLAS LIMITS FROM: LIMITS TO: TIP DESCRIPTION: REMARKS:	DALLAS AT SH 183 RECONSTRUCT	0581-02-124 INTERCHANGE (I	LP 12 PH 1) - TEXAS	C,E STADIUM IN	IRVING ITERCHANGE	TXDOT-DALLAS REV DATE: 07/2010 MPO PROJECT ID: 11527 MTP REFERENCE: IN1-17.22.1 Project History:

DALLAS-FORT WORTH MPO FY 2011-2014 TRANSPORTATION IMPROVEMENT PROGRAM DALLAS DISTRICT PROJECTS

PAGE: 7

APPENDIX D CSJ CITY PROJECT SPONSOR DISTRICT COUNTY HWY PHASE DALLAS **DALLAS DALLAS** 0581-02-128 LP 12 Ε **TXDOT-DALLAS** LIMITS FROM: SH 114 REV DATE: 03/2011 LIMITS TO: IH 35E MPO PROJECT ID: 53048 WIDEN 6 TO 8 LANE FRWY TIP DESCRIPTION: MTP REFERENCE: FT1-17.10.1 REMARKS: **Project History: DALLAS** KAUFMAN 0751-01-040 FM 148 E,R OTHER **TXDOT-DALLAS** LIMITS FROM: FM 148 NORTH OF US 175 REV DATE: 07/2010 LIMITS TO: US 175 MPO PROJECT ID: 54003 REALIGN HIGHWAY EAST OF CRANDALL; 2 LANE FACILITY TIP **DESCRIPTION:** MTP REFERENCE: NRSA1-DAL-29 CITY OF CRANDALL TO DONATE PE AND ROW???PEND AGMT FOR PE/ROW REMARKS: **Project History:** DALLAS **KAUFMAN** OTHER **TXDOT-DALLAS** 0751-02-019 FM 148 E.R US 175, EAST OF CRANDALL LIMITS FROM: REV DATE: 07/2010 LIMITS TO: FM 148 SOUTH OF US 175 MPO PROJECT ID: 54002 TIP REALIGN HIGHWAY EAST OF CRANDALL; 2 LANE FACILITY **DESCRIPTION:** MTP REFERENCE: NRSA1-DAL-29 REMARKS: CITY OF CRANDALL TO DONATE PE AND ROW???PEND AGMT PE/ROW Project History: **TXDOT-DALLAS DALLAS DALLAS** 0918-00-142 **OTHER** LIMITS FROM: IH 20 AT DALLAS/KAUFMAN C/L **REV DATE:** 07/2010 LIMITS TO: WISE/DENTON C/L MPO PROJECT ID: 20088 TIP ROUTE STUDIES FOR DETERMINATION OF LOOP 9 IN KAUFMAN, ROCKWALL, COLLIN, AND **DESCRIPTION: DENTON COUNTIES** MTP REFERENCE: FT1-110.20.1, FT1-10.30.1 REMARKS: **Project History: DALLAS VARIOUS NCTCOG VARIOUS** 0918-00-152 M&O - REGIONAL BICYCLE AND PEDESTRIAN/SUSTAINABLE DEVELOPMENT LIMITS FROM: REV DATE: 07/2010 INITIATIVES/SAFETY AUDIT AND IMPLEMENTATION LIMITS TO: MPO PROJECT ID: 116142 SUSTAINABLE DEVELOPMENT INITIATIVES; SAFETY AUDIT AND IMPLEMENTATION **DESCRIPTION: PLACEHOLDER** MTP REFERENCE: BP2-001 VOC (LBS/DAY): 2.62 REMARKS: NOX (LBS/DAY): 1.10 **Project History:** OTHER DALLAS COLLIN 0918-24-127 CS C **PLANO** LIMITS FROM: ON SPRING CREEK PARKWAY REV DATE: 07/2010 LIMITS TO: AT COIT ROAD IN THE CITY OF PLANO MPO PROJECT ID: 11110 TIP ADD RIGHT AND LEFT TURN LANES (MICHIGAN U-TURN) **DESCRIPTION:** MTP REFERENCE: TSM2-001 REMARKS: LOCAL LET VOC (LBS/DAY): 2.88 NOX (LBS/DAY): 0.67 **Project History: DALLAS COLLIN** C,E OTHER 0918-24-956 **FRISCO** LIMITS FROM: FRISCO/NTTA FIBER OPTIC CONNECTION REV DATE: 07/2010 LIMITS TO: FRISCO TMC TO NTTA - DNT MPO PROJECT ID: 11775 TIP DESIGN & INSTALLATION OF FIBER OPTIC CONNECTION W/THE REGION FIBER DESCRIPTION: CONNECTION FROM FRISCO TMC TO DNT MTP REFERENCE: ITS2-001 **REMARKS:** PEND AGMT/FPAA; LOCAL LET VOC (LBS/DAY): 2904.33 NOX (LBS/DAY): 3101.28 **Project History:**

DALLAS-FORT WORTH MPO FY 2011-2014 TRANSPORTATION IMPROVEMENT PROGRAM DALLAS DISTRICT PROJECTS

PAGE: 8

LLAS DISTRICT PROJE

APPENDIX D DISTRICT COUNTY CSJ CITY **PROJECT SPONSOR** HWY PHASE **DALLAS** COLLIN 0918-24-976 VA C,E **FRISCO FRISCO** LIMITS FROM: IN FRISCO, DALLAS PKWY FROM SH 121 REV DATE: 07/2010 LIMITS TO: WARREN PARKWAY MPO PROJECT ID: 11723 WIDEN NORTHBOUND & SOUTHBOUND FRONTAGE ROADS FROM 2 TO 3 LANES AND TIP DESCRIPTION: INTERSECTION IMPROVEMENTS MTP REFERENCE: FT1-21.10.2 REMARKS: PEND AGMT/FPAA; CITY LOCAL MATCH NOT AVAILABLE UNTIL 2013 **Project History: DALLAS DALLAS** 0918-45-121 VA С **DALLAS DALLAS** TRINITY PARKWAY FROM IH 35E/SH 183 SPLIT LIMITS FROM: REV DATE: 07/2010 LIMITS TO: US 75/175 MPO PROJECT ID: 20180 NEW 6 LANE TOLLWAY NEW LOCATION **DESCRIPTION:** MTP REFERENCE: FT1-26.10.1. FT1- 26.10.2. FT1-26.20.1, IN1-7.26.1, IN1-22.26.1 REMARKS: **Project History: DALLAS** DALLAS 0918-45-269 CS FR **DALLAS** DART LIMITS FROM: ON INWOOD AT MOCKINGBIRD AND FOREST PARK REV DATE: 07/2010 LIMITS TO: MPO PROJECT ID: 526 ADD TURN LANES AND TRAFFIC SIGNAL DESCRIPTION: MTP REFERENCE: TSM2-001 REMARKS: NOX (LBS/DAY): 0.27 VOC (LBS/DAY): 1.14 **Project History: DALLAS** DALLAS 0918-45-270 CS E,R **DALLAS** DART LIMITS FROM: ON AIRDROME FROM LEMMON REV DATE: 07/2010 LIMITS TO: MOCKINGBIRD LN MPO PROJECT ID: 785 INTERSECTION IMPROVEMENT TIP **DESCRIPTION:** MTP REFERENCE: TSM2-001 REMARKS: **Project History:** DALLAS **DALLAS** 0918-45-271 CS Ε **DALLAS** DART LIMITS FROM: ON LEMMON AVE, INWOOD REV DATE: 07/2010 MPO PROJECT ID: LIMITS TO: OAKI AWN 525 INTERSECTION IMPROVEMENTS; NORTHBOUND DUAL LEFT TURN LANES **DESCRIPTION:** MTP REFERENCE: TSM2-001 REMARKS: VOC (LBS/DAY): 8.36 NOX (LBS/DAY): 1.95 **Project History:** DALLAS 0918-45-272 DALLAS DALLAS C.E DART LIMITS FROM: ON LEMMON AVENUE FROM BLUFFVIEW REV DATE: 07/2010 LIMITS TO: AIRDROME MPO PROJECT ID: 2785 TIP WIDEN FROM 6 TO 8 LANES DIVIDED URBAN DESCRIPTION: MTP REFERENCE: RSA1-36.15, RSA1-36.2 **REMARKS: Project History: DALLAS** DALLAS 0918-45-374 **DALLAS TXDOT-DALLAS** LIMITS FROM: IH 635/GREENVILLE AVE; ON VALLEY VIEW/WALNUT FROM **REV DATE:** 02/2011 LIMITS TO: FOREST RIDGE DR MPO PROJECT ID: 684 INTERSECTION IMPROVEMENTS TIP DESCRIPTION: MTP REFERENCE: NRSA1-DAL-19, TSM2-001 REMARKS: **Project History:**

DALLAS-FORT WORTH MPO FY 2011-2014 TRANSPORTATION IMPROVEMENT PROGRAM DALLAS DISTRICT PROJECTS APPENDIX D

PAGE: 9

CITY PROJECT SPONSOR DISTRICT COUNTY CSJ HWY PHASE **DALLAS** DALLAS 0918-45-381 CS С **DALLAS TXDOT-DALLAS** LIMITS FROM: ON PARK LANE FROM US 75 REV DATE: 02/2011 LIMITS TO: **GREENVILLE AVE** MPO PROJECT ID: 665.2 WIDEN ROADWAY FROM 4 TO 5 LANES (2 EASTBOUND AND 3 WESTBOUND) TIP DESCRIPTION: MTP REFERENCE: RSA1-95.0 REMARKS: **Project History: DALLAS** DALLAS 0918-45-812 C,E,R **IRVING IRVING** CS LIMITS FROM: ON CONFLANS RD FROM W OF SH 161 REV DATE: 08/2011 LIMITS TO: VALLEY VIEW LANE IN CITY OF IRVING MPO PROJECT ID: 11237.2 CONSTRUCT 4-LANE DIVIDED FACILITY TIP **DESCRIPTION:** MTP REFERENCE: NRSA1-DAL-11 REMARKS: **Project History: DALLAS** DALLAS 0918-45-848 DALLAS **TXDOT-DALLAS** LIMITS FROM: RAILROAD RELIABILITY PARTNERSHIP PROGRAM - NORTH DALLAS/DART RAILROAD **REV DATE:** 02/2011 **CROSSINGS 10 INTERSECTIONS** LIMITS TO: AT DART RR INCLUDING MCCALLUM, CAMPBELL RD, DAVENPORT EAST-WEST PORTION, MPO PROJECT ID: 11258.13 HILLCREST, COIT, KNOLL TRAIL DR, MEANDERING WAY, DAVENPORT NORTH-SOUTH PORTION, DICKERSON, & DALLAS PKWY AT DART UPGRADE GATES & EXTEND CROSSING SURFACE TO ACCOMMODATE PEDESTRIANS AT TIP **DESCRIPTION:** ALL LOCATIONS; UPGRADE TO QUAD GATES & WIDEN RDWY APPROACHES AT MTP REFERENCE: DICKERSON; RESURFACE VEHICLE CROSSING AT COIT & DICKERSON; INSTALL MEDIANS AT DAVENPORT (EAST-WEST PORTION), KNOLL TRAIL, MEANDERING WAY, & DAVENPORT (NORTH-SOUTH PORTION REMARKS: CANCEL PROJECT **Project History:** DALLAS DALLAS 0918-45-862 VA C.R **DALLAS** NTTA LIMITS FROM: TRINITY PARKWAY FROM IH 35E/SH 183 SPLIT REV DATE: 07/2010 LIMITS TO: US 75/175 MPO PROJECT ID: 11538 CONSTRUCT NEW LOCATION 6 LANE TOLLWAY (TOLL) **DESCRIPTION:** MTP REFERENCE: FT1-26.10.1, FT1-26.10.2, FT1-26.20.1, IN1-22.26.1 **REMARKS: Project History: DALLAS DALLAS** 0918-45-864 CS Ε CARROLLTON CARROLLTON ON WHITLOCK RD. FROM IH 35E LIMITS FROM: REV DATE: 02/2012 LIMITS TO: OLD DENTON RD MPO PROJECT ID: 11005 RECONSTRUCT 4 LANE UNDIVIDED TO FOUR LANE DIVIDED WITH LEFT TURNS **DESCRIPTION:** MTP REFERENCE: NRSA1-DAL-8, TSM2-001 REMARKS: MOVE PHASE TO FY2015; ROW 100% RESPONSIBILITY OF LOCALS PER AFA **Project History: DALLAS DALLAS DALLAS** 0918-45-884 DALLAS CO LIMITS FROM: ON MEDICAL DISTRICT DR, FROM IH 35E REV DATE: 06/2012 LIMITS TO: HARRY HINES BLVD MPO PROJECT ID: 11727 RECONSTRUCT AND WIDEN FROM 4-LANE TO 6-LANE DIVDED TIP DESCRIPTION: MTP REFERENCE: NRSA1-DAL-39 FORMERLY MOTOR ST; LOCAL CONTRIBUTION PAID BY CITY OF DALLAS AND DALLAS REMARKS: COUNTY; FEDERAL EARMARK TO BE USED FOR PE, ROW, AND UTILITIES PENDING FHWA APPROVAL **Project History:**

DALLAS-FORT WORTH MPO FY 2011-2014 TRANSPORTATION IMPROVEMENT PROGRAM DALLAS DISTRICT PROJECTS APPENDIX D

PAGE: 10

DISTRICT	COUNTY	CSJ	HWY	PHASE	APPENDIX D CITY	PROJECT SPONSOR
DALLAS LIMITS FROM: LIMITS TO: TIP DESCRIPTION: REMARKS:	DALLAS LEMMON AVENU AT BLUFFVIEW INTERSECTION	0918-45-900 JE IMPROVEMENTS	МН	С	DALLAS	DART REV DATE: 07/2010 MPO PROJECT ID: 533 MTP REFERENCE: TSM2-001 NOX (LBS/DAY): 4.08 VOC (LBS/DAY): 7.67 Project History:
DALLAS LIMITS FROM: LIMITS TO: TIP DESCRIPTION: REMARKS:		D IN RICHARDSO		C,E PBELL ROAI	OTHER DIALONG CENTRAL TRAIL	RICHARDSON REV DATE: 07/2010 MPO PROJECT ID: 11797 MTP REFERENCE: BP2-017 NOX (LBS/DAY): 1.91 VOC (LBS/DAY): 4.56 Project History:
DALLAS LIMITS FROM: LIMITS TO: TIP DESCRIPTION: REMARKS:	BROADWAY NO CONSTRUCT PE CARROLLTON	0918-45-920 /MAIN, BELTLINE/E RTH OF CROSBY DESTRIAN CONN AA; DART IS LOCA	ECTION BETW		OTHER RAIL STATION AND DOWNT TRANSFER	DART REV DATE: 07/2010 MPO PROJECT ID: 11585 OWN MTP REFERENCE: BP2-016 NOX (LBS/DAY): 0.23 VOC (LBS/DAY): 0.54 Project History:
DALLAS LIMITS FROM: LIMITS TO: TIP DESCRIPTION: REMARKS:		RD LANE, IN DALLA		E,R B LEFT TURN	DALLAS N STORAGE AND NB RAMP	DART REV DATE: 07/2010 MPO PROJECT ID: 2795 MTP REFERENCE: TSM2-001 NOX (LBS/DAY): 0.25 VOC (LBS/DAY): 1.06 Project History:
DALLAS LIMITS FROM: LIMITS TO: TIP DESCRIPTION: REMARKS:	US 67	0918-45-990 D FROM FORT WO I LANES ON HAMP 8043-18-006		C,E :	OTHER	DART REV DATE: 07/2010 MPO PROJECT ID: 523 MTP REFERENCE: TSM2-001 NOX (LBS/DAY): 3.52 VOC (LBS/DAY): 15.11 Project History:
DALLAS LIMITS FROM: LIMITS TO: TIP DESCRIPTION: REMARKS:	BELT LINE ROAL	RURAL TO A 2/4	CS LANE DIVIDED	C,R) ARTERIAL	GRAND PRAIRIE	DALLAS CO REV DATE: 11/2011 MPO PROJECT ID: 20213 MTP REFERENCE: NRSA1-DAL-107 Project History: PROJECT PARTIALLY FUNDED WITH PGBT EE LOAN REPAYMENT FUNDS (RTR 121-DA2 FUNDS)
DALLAS LIMITS FROM: LIMITS TO: TIP DESCRIPTION: REMARKS:	O'CONNOR BLVI	ORRIDOR LIGHT R			IRVING EADS AND FACILITIES FOR	DART REV DATE: 02/2012 MPO PROJECT ID: 11316 MTP REFERENCE: TR1-10309.1 NOX (LBS/DAY): 9.18 VOC (LBS/DAY): 10.10 Project History:

DALLAS-FORT WORTH MPO FY 2011-2014 TRANSPORTATION IMPROVEMENT PROGRAM DALLAS DISTRICT PROJECTS

PAGE: 11

APPENDIX D

CITY **PROJECT SPONSOR** DISTRICT COUNTY CSJ HWY PHASE **DALLAS DALLAS** 0918-47-065 VA С DE SOTO **DESOTO** LIMITS FROM: MURPHY PARK; LANCASTER LINK REV DATE: 02/2011 LIMITS TO: IH 35E MPO PROJECT ID: 11049 CONSTRUCTION OF AN 8' CONCRETE PEDESTRIAN AND BICYCLE TRAIL FROM MURPHY TIP DESCRIPTION: PARK INTO LANCASTER, INCLUDING A SIGNIFICANT PEDESTRIAN BRIDGE MTP REFERENCE: REMARKS: CANCEL PROJECT NOX (LBS/DAY): 0.21 VOC (LBS/DAY): 0.49 **Project History: DALLAS VARIOUS** 0918-47-939 IH 635 С **DALLAS NCTCOG** LIMITS FROM: HOV 3+ SUBSIDY FOR IH 635 (LBJ) REV DATE: 11/2011 LIMITS TO: MPO PROJECT ID: 20263 HOV 3+ SUBSIDY TIP MTP REFERENCE: FT3-007, FT3-010 DESCRIPTION: REMARKS: Project History: PROJECT FUNDED WITH PGBT EE LOAN REPAYMENT (TO BE REPAID INTO RTR 121-DA1 ACCOUNT) DALLAS **DALLAS** 0918-47-976 CS C,E DALLAS **DALLAS** LIMITS FROM: 8 INTERSECTIONS AT KSC RR IN DALLAS AT E DALLAS/KCS RR CROSSINGS REV DATE: 07/2010 PEAVY RD. GUS THOMASSON RD. BARNES BRIDGE RD. CENTERVILLE RD. LAKELAND DR. MPO PROJECT ID: LIMITS TO: 11258.9 HIGHLAND DR, SANTA ANNA AVE, & ST FRANCIS AVE AT KCS RR UPGRADE GATES AND INSTALL MEDIANS AT ALL LOCATIONS; INSTALL SIGNAGE AT **DESCRIPTION:** PEAVY, GUS THOMASSON, LAKELAND, HIGHLAND, & ST FRANCIS; RESURFACE AT MTP REFERENCE: FP2-350 LAKELAND & ST FRANCIS REMARKS: PEND AGMT/FPAA; LOCAL LET **Project History: DALLAS ROCKWALL** 1016-01-023 FM 551 E,R OTHER **TXDOT-DALLAS** LIMITS FROM: IH 30 REV DATE: 07/2010 MPO PROJECT ID: LIMITS TO: SH 66 53051 TIP RECONSTRUCT 2-LANE TO 3-LANE W/ CONTINUOUS LEFT TURN LANE **DESCRIPTION:** MTP REFERENCE: TSM2-001 REMARKS: **Project History: DALLAS DALLAS** 1068-04-119 IH 30 E.R **GRAND PRAIRIE TXDOT-DALLAS** LIMITS FROM: SH 161 **REV DATE:** 07/2010 LIMITS TO: NW 7TH STREET IN GRAND PRAIRIE MPO PROJECT ID: 52527 TIP CONSTRUCT THREE LANE FRONTAGE ROADS **DESCRIPTION:** MTP REFERENCE: FT1-28.50.1 REMARKS: TPP(S) MEMO 7-28-99; ROW BY TXDOT; (SEGMENT 5) **Project History: DALLAS DALLAS** С **GRAND PRAIRIE TXDOT-DALLAS** 1068-04-122 **IH 30** LIMITS FROM: BELT LINE RD REV DATE: 07/2010 LIMITS TO: MACARTHUR BLVD MPO PROJECT ID: 52520 CONSTRUCT 2/3 FRONTAGE ROADS TIP DESCRIPTION: MTP REFERENCE: FT1-28.50.1 REMARKS: **Project History: DALLAS** DALLAS 1068-04-149 IH 30 OTHER **TXDOT-DALLAS** LIMITS FROM: **NW 7TH STREET** REV DATE: 07/2010 LIMITS TO: **BELTLINE ROAD** MPO PROJECT ID: 54033 TIP CONSTRUCT 3 LANE WB FRONTAGE ROAD **DESCRIPTION:** MTP REFERENCE: FT1-28.50.1 REMARKS: **Project History:**

DALLAS-FORT WORTH MPO FY 2011-2014 TRANSPORTATION IMPROVEMENT PROGRAM DALLAS DISTRICT PROJECTS APPENDIX D

PAGE: 12

CSJ CITY PROJECT SPONSOR DISTRICT COUNTY HWY PHASE **DALLAS ROCKWALL** 1290-03-016 SH 276 Ε **ROCKWALL TXDOT-DALLAS** REV DATE: LIMITS FROM: FM 549 07/2010 LIMITS TO: FM 551 MPO PROJECT ID: 51255 RECONSTRUCT AND WIDEN 2 LANE RURAL TO 6 LANE DIVIDED URBAN TIP DESCRIPTION: MTP REFERENCE: RSA1-612.1 REMARKS: NO ROW REQ'D **Project History: DALLAS ROCKWALL** 1290-03-020 SH 276 E.R OTHER TXDOT-DALLAS LIMITS FROM: FM 551 REV DATE: 07/2010 LIMITS TO: FM 548 MPO PROJECT ID: 52524 RECONSTRUCT AND WIDEN 2 LANE RURAL TO 6 LANE DIVIDED URBAN **DESCRIPTION:** MTP REFERENCE: RSA1- 612.1 REMARKS: **Project History: DALLAS** ROCKWALL OTHER 1290-04-011 SH 276 E.R TXDOT-DALLAS LIMITS FROM: FM 548 REV DATE: 07/2010 LIMITS TO: **COUNTY ROAD 2472** MPO PROJECT ID: 54035 RECONSTRUCT AND WIDEN 2 LANE RURAL TO 6 LANE DIVIDED URBAN **DESCRIPTION:** MTP REFERENCE: RSA1- 612.1 REMARKS: W/ 1290-03-020 Project History: **DALLAS** KAUFMAN **OTHER TXDOT-DALLAS** 1494-03-001 FM 3486 LIMITS FROM: FM 986 **REV DATE:** 07/2010 LIMITS TO: SH 34, NW MPO PROJECT ID: 54036 TIP CONSTRUCT NEW 2-LANE FM HIGHWAY **DESCRIPTION:** MTP REFERENCE: NRSA1-DAL-111 REMARKS: SCHMTC APPRVD 03-13-06: ROW BY COUNTY **Project History: DALLAS** DENTON 2054-02-015 FM 2181 **DENTON TXDOT-DALLAS** LIMITS FROM: LILLIAN MILLER IN DENTON **REV DATE:** 07/2010 LIMITS TO: HICKORY CREEK ROAD MPO PROJECT ID: 20216 TIP WIDEN 2 LANE RURAL ROADWAY TO 6 LANES DIVIDED URBAN DESCRIPTION: MTP REFERENCE: RSA1-366.1 REMARKS: DENTON CNTY PROVIDES PLANS; NEED LPAFA; LOCAL CONTRIBUTION PAID BY DENTON COUNTY **Project History:** DALLAS DENTON 2250-02-014 IP 288 FR OTHER **DENTON CO** LIMITS FROM: US 380 WEST OF DENTON REV DATE: 07/2010 LIMITS TO: IH 35W SOUTH OF DENTON MPO PROJECT ID: 20175.53075 CONSTRUCT TWO LANE RURAL ROADWAY ON NEW LOCATION PH 1 OF ULTIMATE **DESCRIPTION:** FREEWAY - EXTENSION OF LOOP 288 MTP REFERENCE: RSA1-360.3 REMARKS: **Project History: DALLAS** DALLAS 2374-01-133 IH 635 C.E.R DALLAS TXDOT-DALLAS LIMITS FROM: REV DATE: SKILLMAN 11/2011 LIMITS TO: MILLER ROAD MPO PROJECT ID: 11034.1. 11034.2 CANCELLED - CONSTRUCT SOUTHBOUND/EASTBOUND 0 TO 4 LANE FRONTAGE ROADS **DESCRIPTION:** MTP REFERENCE: CANCELLED - FT1-131.10.1 REMARKS: **CANCELLED** Project History: PROJECT CANCELLED

DALLAS-FORT WORTH MPO FY 2011-2014 TRANSPORTATION IMPROVEMENT PROGRAM DALLAS DISTRICT PROJECTS APPENDIX D

PAGE: 13

DISTRICT	COUNTY	CSJ	HWY	PHASE	CITY	PROJECT SPONSOR
DALLAS LIMITS FROM: LIMITS TO: TIP DESCRIPTION: REMARKS:	DALLAS MIDWAY ROAD SH 289 (PRESTO IMPROVE 8 LAN	2374-01-136 DN ROAD) IE FREEWAY AND	IH 635 CONSTRUCT	E,R ⁻ 6 HOV/MAN	OTHER AGED LANES	TXDOT-DALLAS REV DATE: 03/2011 MPO PROJECT ID: 54044 MTP REFERENCE: FT1-130.30.2 Project History:
DALLAS LIMITS FROM: LIMITS TO: TIP DESCRIPTION: REMARKS:	DALLAS WEST OF GREE WEST OF ABRA IMPROVE FREE	MS ROAD	IH 635 10 LANES ANI	E D ADD 4 HO\	OTHER //MANAGED LANES	TXDOT-DALLAS REV DATE: 03/2011 MPO PROJECT ID: 54037 MTP REFERENCE: FT1-131.10.1 Project History:
DALLAS LIMITS FROM: LIMITS TO: TIP DESCRIPTION: REMARKS:	DALLAS SKILLMAN STRE WEST OF PLANI IMPROVE FREE	O ROAD	IH 635 10 AND ADD 2	E 2 CONCURRE	DALLAS ENT HOV/MANAGED LANES	TXDOT-DALLAS REV DATE: 07/2010 MPO PROJECT ID: 54038 MTP REFERENCE: FT1-131.10.2 Project History:
DALLAS LIMITS FROM: LIMITS TO: TIP DESCRIPTION: REMARKS:		RR (WEST OF SH	•	E,R D ADD 2 COM	GARLAND NCURRENT HOV/MANAGED	TXDOT-DALLAS REV DATE: 07/2010 MPO PROJECT ID: 54039 D LANES MTP REFERENCE: FT1-131.10.2 Project History:
DALLAS LIMITS FROM: LIMITS TO: TIP DESCRIPTION: REMARKS:	DALLAS EAST OF CENTE OATES DRIVE IMPROVE FREE		IH 635 10 LANES ANI	E D ADD 2 COM	GARLAND NCURRENT HOV/MANAGED	TXDOT-DALLAS REV DATE: 07/2010 MPO PROJECT ID: 54040 D LANES MTP REFERENCE: FT1-131.10.3 Project History:
DALLAS LIMITS FROM: LIMITS TO: TIP DESCRIPTION: REMARKS:	DALLAS SOUTH OF GRO US 80 CONSTRUCT 2 I AVE		IH 635 ND FRONTAG	E,R SE RD TO PR	MESQUITE	TXDOT-DALLAS REV DATE: 03/2011 MPO PROJECT ID: 53053 DWAY MTP REFERENCE: FT1-131.20.1 Project History:
DALLAS LIMITS FROM: LIMITS TO: TIP DESCRIPTION: REMARKS:		2374-04-066 HILL RD IN DUNC <i>A</i> GHT AND LEFT TU		C N COCKREL	DUNCANVILLE L HILL AT FRONTAGE ROA	TXDOT-DALLAS REV DATE: 02/2011 MPO PROJECT ID: 11738.1,11738.2 MTP REFERENCE: TSM2-001 NOX (LBS/DAY): 0.70 VOC (LBS/DAY): 3.01 Project History:

DALLAS-FORT WORTH MPO FY 2011-2014 TRANSPORTATION IMPROVEMENT PROGRAM DALLAS DISTRICT PROJECTS APPENDIX D

T WORTH MPO PAGE: 14 TION IMPROVEMENT PROGRAM

					APPENDIX D	PDG ISST SPONSOR					
DISTRICT	COUNTY	CSJ	HWY	PHASE	CITY	PROJECT SPONSOR					
DALLAS LIMITS FROM: LIMITS TO: TIP DESCRIPTION: REMARKS:		2374-07-046 ROAD (BNSF RR) EWAY AND ADD 4 H	IH 635	E ED LANES	IRVING	TXDOT-DALLAS REV DATE: 03/2011 MPO PROJECT ID: 54042					
						MTP REFERENCE: FT1-130.20.2					
						Project History:					
DALLAS	DALLAS	2374-07-063	IH 635	E,R	OTHER	TXDOT-DALLAS					
LIMITS FROM: LIMITS TO: TIP DESCRIPTION: REMARKS:	ROYAL LANE BELT LINE RD					REV DATE: 07/2010 MPO PROJECT ID: 54047					
	CONSTRUCT 2/3 LANE WESTBOUND FRONTAGE ROAD, RAMP REVERSALS, BRIDGE, AND										
	Project History:										
DALLAS	COLLIN	2845-01-014	FM 455	E,R	OTHER	TXDOT-DALLAS					
LIMITS FROM: LIMITS TO:	SH 5 WEST OF WILD	A ROSE I N				REV DATE: 07/2010 MPO PROJECT ID: 52559					
TIP		Y TO 4 LANE URBA	AN DIVIDED,	ULTIMATE 6 L	ANE DIVIDED						
DESCRIPTION: REMARKS:	COLLIN CO TO	DONATE PLANS, C	ITY OF ANN	A TO DONATE	PE FUNDS	MTP REFERENCE: NRSA1-DAL-51					
		Project History:									
DALLAS	COLLIN	2845-01-015	FM 455	E,R	OTHER	COLLIN COUNTY					
LIMITS FROM:	WEST OF WILD SH 121	ROSE LANE				REV DATE: 07/2010 MPO PROJECT ID: 54063					
LIMITS TO: TIP	_	LANE URBAN DIVII	DED ON NE	W ALIGNMENT	-						
DESCRIPTION: REMARKS:	TO BE FUNDED	MTP REFERENCE: NRSA1-DAL-52 TO BE FUNDED BY COLLIN COUNTY									
						Project History:					
DALLAS	DALLAS	2964-06-011	SH 190	E,R	OTHER	TXDOT-DALLAS/NTTA					
LIMITS FROM:	IH 30					REV DATE: 07/2010					
LIMITS TO: TIP DESCRIPTION: REMARKS:	US 80 NEW LOCATION	N 6 LANE TOLLWAY				MPO PROJECT ID: 54015					
	(911): EAST BR	ANCH: EIS ONGOI	NG			MTP REFERENCE: FT1-18.10.1					
	(911); EAST BRANCH; EIS ONGOING Project History:										
DALLAS LIMITS FROM: LIMITS TO: TIP DESCRIPTION: REMARKS:	DALLAS	2964-06-012	SH 190	E	OTHER	TXDOT-DALLAS					
	US 80					REV DATE: 07/2010					
	IH 20 NEW LOCATION	N 6 LANE TOLLWAY	(MPO PROJECT ID: 54070						
	(912); EAST BR	ANCH; EIS ONGOI	NG		MTP REFERENCE: FT1-18.10.1						
						Project History:					
DALLAS LIMITS FROM: LIMITS TO: TIP DESCRIPTION: REMARKS:	DENTON	3547-03-004	SH 121	E	OTHER	TXDOT-DALLAS					
	DALLAS COUNT			REV DATE: 07/2010							
	EAST OF BUSINESS 121H CONSTRUCT CONCRETE TRAFFIC BARRIER AND TRANSITIONS FROM DALLAS COUNTY; I: WIDEN FREEWAY TO TEN LANES MPO PROJECT ID: 54051 MPO PROJECT ID: 54051 MPO PROJECT ID: 54051										
						,					
						Project History:					

DALLAS-FORT WORTH MPO FY 2011-2014 TRANSPORTATION IMPROVEMENT PROGRAM DALLAS DISTRICT PROJECTS APPENDIX D

AS-FORT WORTH MPO PAGE: 15
SPORTATION IMPROVEMENT PROGRAM

DISTRICT	COUNTY	CSJ	HWY	PHASE	CITY	PROJECT SPONSOR
DALLAS	DALLAS	3547-04-001	SH 121	Е	OTHER	TXDOT-DALLAS
LIMITS FROM:		N BUSINESS 121H				REV DATE: 07/2010
LIMITS TO: TIP	DENTON COU		IINO			MPO PROJECT ID: 54059
DESCRIPTION:	TRANSITION	OF FREEWAY WIDEN	NING			MTP REFERENCE: FT1-11.50.1
REMARKS:						
						Project History:
DALLAS	DENTON	3559-01-004	SH 170	E	OTHER	NTTA
LIMITS FROM:	TARRANT COL	JNTY LINE				REV DATE: 03/2011
LIMITS TO:	SH 114 INTER	CHANGE				MPO PROJECT ID: 54068
TIP	CONSTRUCT (6 LANE TOLLWAY BI	ETWEEN EXI	STING FRON		
DESCRIPTION:	TID					MTP REFERENCE: FT1-5.20.2
REMARKS:	TIP AMENDME	NT; PEND AGMT WI	IHNITA			
						Project History: