

State of the Region

North Central Texas Council of Governments

Topics

- Welcome and meeting incidentals
- GIS at NCTCOG
- Update on Regional Cooperative Projects
- Landuse, Features & Subdivisions
- Regional Data Center (RDC)
- Research & Information Services Network (RISN)
- Q&A





North Central Texas Council of Governments

Departments with GIS

- Community Services
- Emergency Preparedness
- Environment & Development
- Research & Information Services
- Transportation
- Workforce Development



State of the Region

- External GIS Coordination
 - Coordinate Regional GIS Meetings
 - Manage regional data projects
 - Make data available to the region
- Internal Mapping & Updates
 - Update existing regional layers
 - Create new regional layers
 - Use GIS data in research-related projects
- GIS Programming (support both internal & external processes)
 - Manage GIS databases and servers
 - Create applications
 - Other super techie stuff!

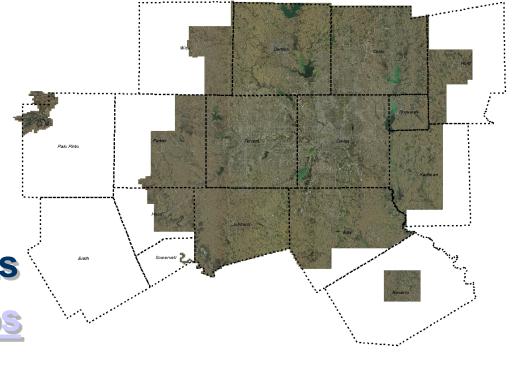




Cooperative Data Projects

2015 Aerial Photography

- 4-band
- Leaf-off
- 6" with some 3"
- WMS, Tiff & MrSID formats
- www.dfwmaps
 .com



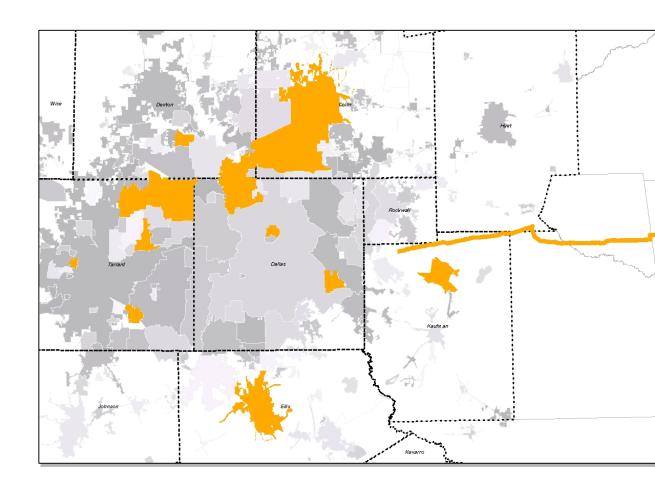


State of the Region





2016 Aerial Photography





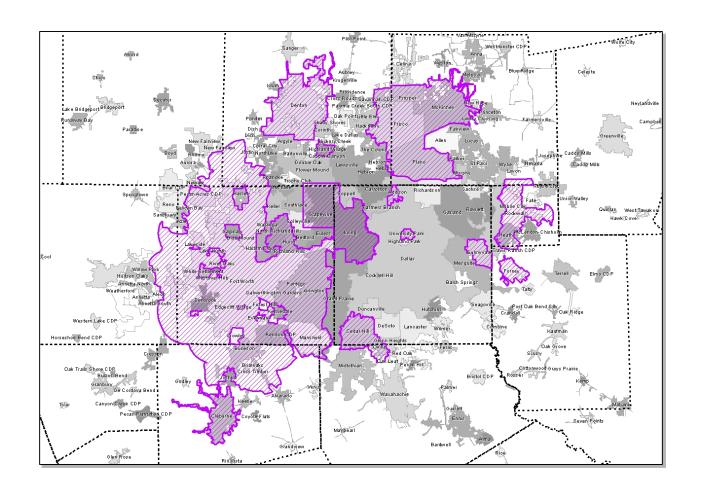
2015 & 2016 Planimetrics





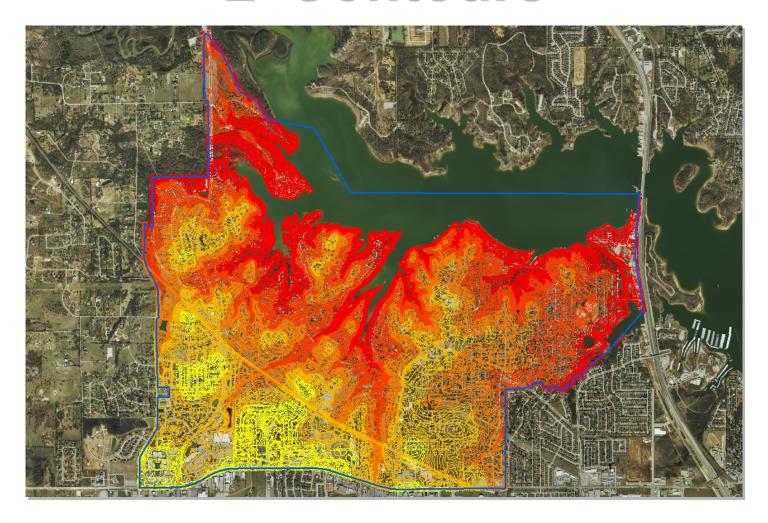
Bridges

2015 LiDAR Coverage





2' Contours







2015 Land Use

2015 Land Use – Primary Data Sources

- Parcel data supplied by local appraisal districts
- Land use data supplied by local cities
- Orthophotos acquired through NCTCOG's Digital Aerial Photography Cooperative Program
- Hydrography data from the U.S. Geological Survey
- Roads data supplied by 9-1-1 Department and local entities
- Parks layer maintained by RIS
- Features data, such as cemeteries, that are included in NCTCOG's Features layer
- Development data, such as apartments, that are captured by NCTCOG's Development Monitoring Program



2015 Land Use - Summary

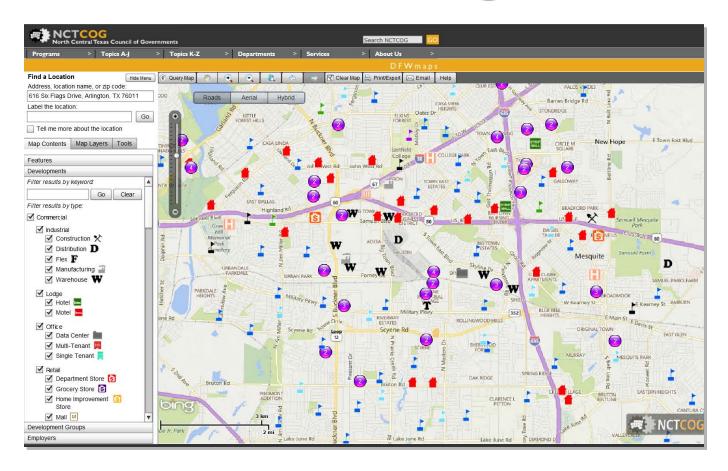
- Cover all 16 counties
- Cover > 8 million acres
- 34 Categories
- Methodology comparable to that used in development of the 2010 inventory and similar to that used in development to the 2005 layer
- Available through the RDC and DFWmaps
 - Interactive query and downloadable data for cities and counties
 - GIS layer in shapefile format
 - Generalized layer on DFWmaps.com







Coming Soon to Features: Alternative Fueling Stations





Coming Soon to Features: Alternative Fueling Stations

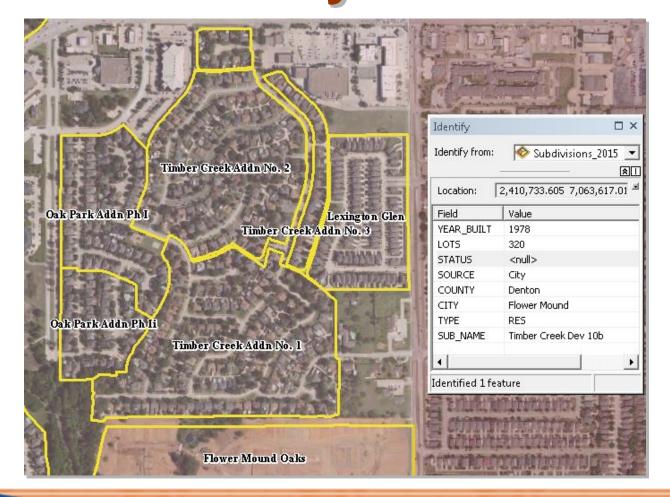
- Source is US Department of Energy
- Will be updated each year
- Will include station types:
 - Biodiesel
 - CNG
 - Electric
 - Ethanol
 - Hydrogen
 - LNG
 - Propane
- Available through the RDC





North Central Texas Council of Governments

Coming Soon: Subdivisions Layer





Coming Soon: Subdivisions Layer

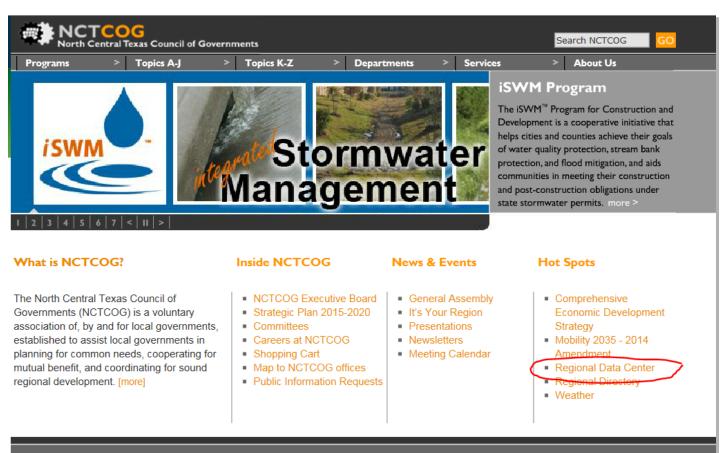
- Approximate boundaries for residential subdivisions
- Source is local appraisal districts and cities
- Will be updated each year
- Attributes include:
 - Name
 - Number of lots
 - Year
- Available through the RDC






Regional Data Center (RDC)

RDC

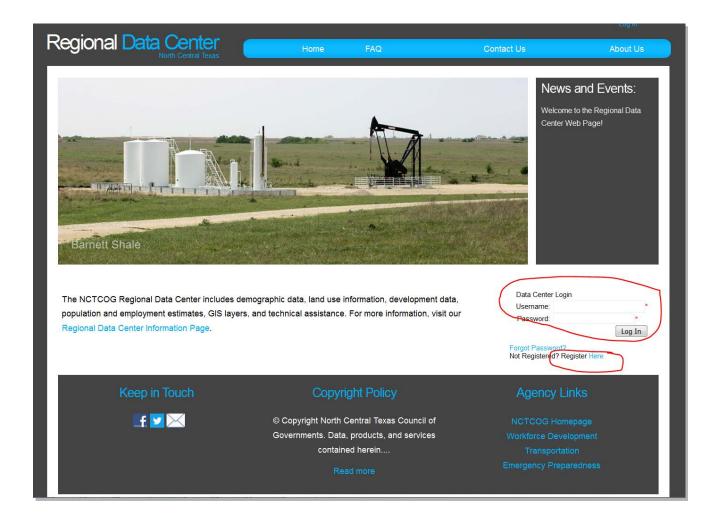




North Central Texas Council of Governments | 616 Six Flags Drive P.O. Box 5888 Arlington, TX 76005-5888 Main Operator: (817) 640-3300 | Fax: (817) 640-7806



RDC - rdc.nctcog.org





RDC - rdc.nctcog.org

- Portal for access to RIS GIS and other data
- No charge, but an account is required
- Logging in:
 - Username email address
 - Password determined by user (COG staff cannot see these)
- Data available includes:
 - U.S. Census data
 - Demographic and Employment data developed by COG
 - Development data tracked by COG
 - GIS data layers



RDC – GIS Layers

Boundaries

- City Limits
- Counties
- MPA
- NCTCOG Region
- Nonattainment Areas
- School Districts
- TexasCongressionalDistricts
- Texas COGs
- Texas House Districts

Texas StateDistrict

Census

- 2000 Tracts, Block
 Groups, and
 Blocks
- 2000 UrbanClusters
- 2000 Urban Areas
- 2010 Tracts, BlockGroups, andBlocks
- **2010 Places**
- 2010 Urban Areas

Forecast

- Districts
- Traffic SurveyZones

Environmental

- Ozone Monitors
- Parks
- Soils
- Vegetation



RDC – GIS Layers

- Hydrology
 - Ares
 - Flowline
 - Line
 - Point
 - Subbasin
 - Waterbody
 - HydrologicUnits
 - Lakes

- Land Use
 - -1995
 - -2000
 - -2005
 - -2010
 - -1990

- Transportation
 - Airports
 - Highways
 - Passenger RailStations
 - Rail Lines
 - Road

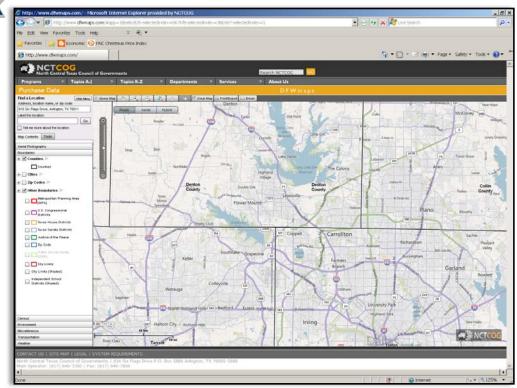




Research and Information Services Network (RISN)

RISN

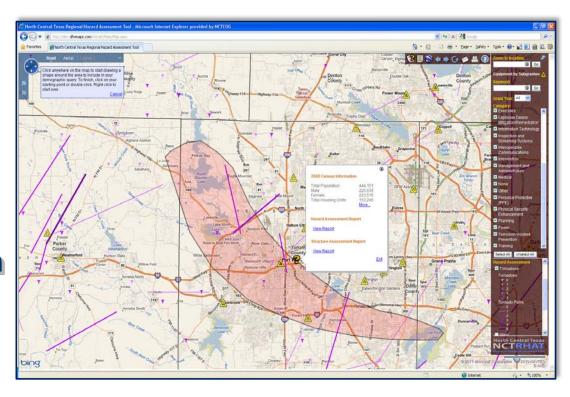
- Standard Framework
 - Bing Maps Platform
 - Interactive
 - Road/aerial Views
- Can Include
 - COG Data
 - Proprietary Data
 - Static maps/queries
 - Dynamic Reporting
 - Custom Development



RISN

Applications

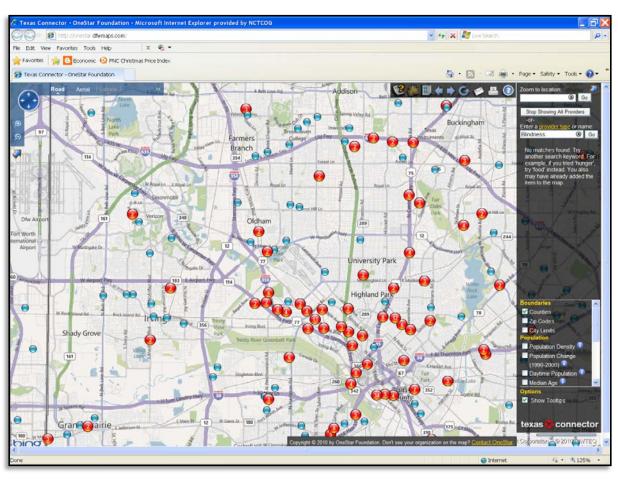
- Economic development
- Planning
- Site selection
- Public outreach
- Small-area demographic analysis





State of the Region

RISN



RISN Data Layers

- Demographic data
- Major developments
- Weather information
- Land use
- Parcels
- Traffic counts
- Employment data
- Planimetrics

Proprietary Data Layers

- Trash days
- Crime data
- Homeowners associations



Questions?



Shelley Broyles GIS Project Coordinator

sbroyles@nctcog.org

Donna Coggeshall Research Manager

dcoggeshall@nctcog.org

